



### Rainfall Forecast

#### Forecast: 8a Sat-8p Sun



#### **Quick Points**

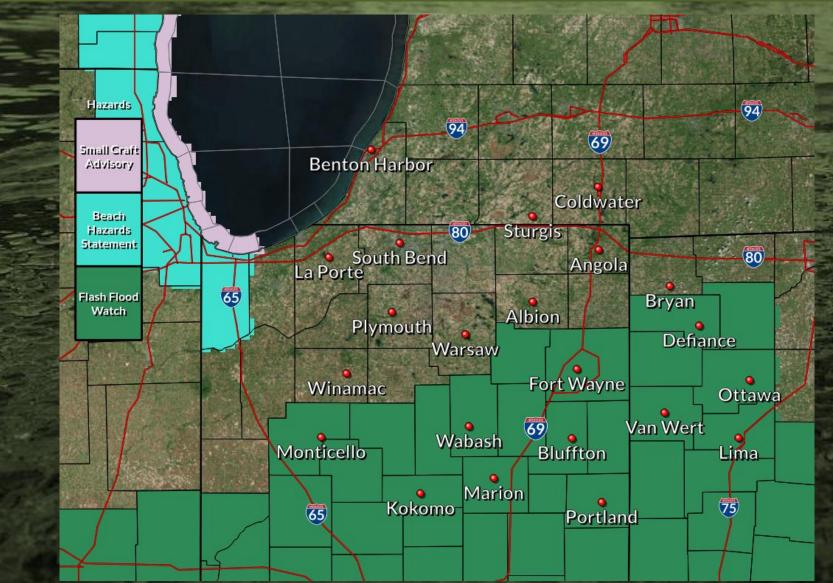
- Greatest impacts expected south of U.S. 24
- Lesser rainfall totals near the lake
- Minor to moderate river flooding possible
- Timing: Saturday afternoon through early Monday morning





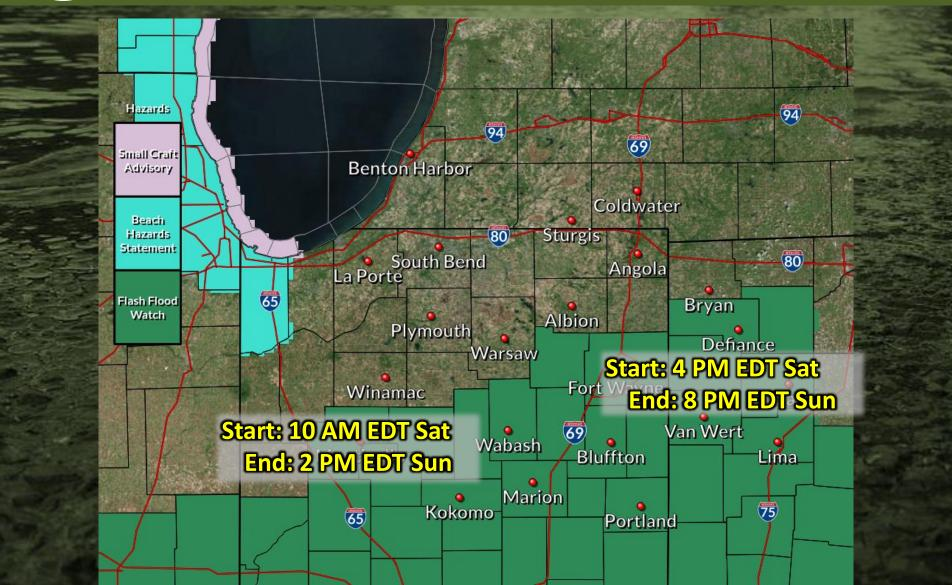
#### Flash Flood Watch in effect 8a Sat – 8p Sun

For northern IN and northwest OH





### Estimated Heavy Rain Start and End Times



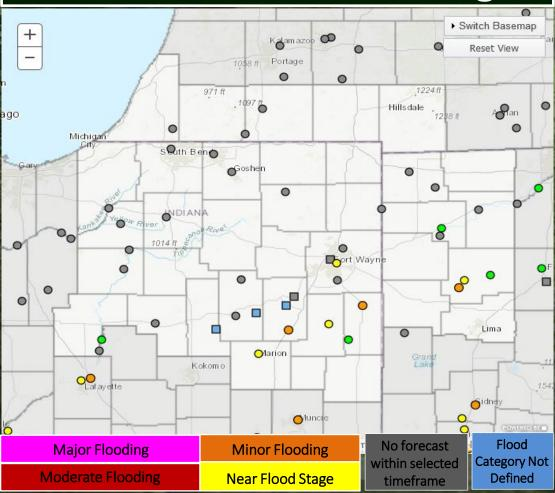




# River Flooding Forecast

http://water.weather.gov/ahps2/index.php?wfo=iwx

## Forecast River Flood Stages



#### **Quick Points**

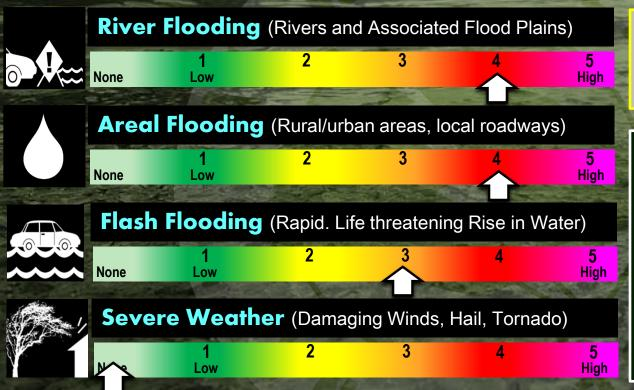
- Minor to Moderate flooding possible
- Rivers can rise quickly
- Monitor forecasts closely



## Threats & Confidence

#### **Potential Threats**

Confidence





- Confidence in flooding rainfall is high
- Specific location of extreme rainfall is medium
- Tight cut-off in rainfall amounts



# River Monitoring



For River stage & forecast data, visit https://water.weather.gov/ahps

#### Will the River Flood?

Visit our AHPS page to see the forecast

- See recent river stage observations
- See forecast river stages for certain locations during active weather
- To see the hydrograph for the station, hover over one of the dots that represent gages
- You can also view historical crest & impact information

